Location and Activity

Label	Location	Activity
Rodman Road	Androscoggin County, Maine	Crossing Improvements
Hotel Road	Androscoggin County, Maine	Crossing Improvements
Turnouts 1, 2, 3, and 4	Androscoggin County, Maine	Turnout Improvements
Turnout 5	Androscoggin County, Maine	Turnout Improvements
Berlin 34.5-37	Androscoggin County, Maine	CWR and Ties
Berlin 41-43	Oxford County, Maine	CWR and Ties
Number 6 Road	Oxford County, Maine	Crossing Improvements
Berlin 45-47	Oxford County, Maine	CWR and Ties
Berlin 101-103	Coös County, New Hampshire	CWR
Berlin 127.2-133.3	Coös County, New Hampshire and Essex County, Vermont	CWR
Turnouts 6, 7, 8, 9, 10, and 11	Essex County, Vermont	Turnout Improvements
Sherbrooke 0.26-1.2	Essex and Orleans Counties, Vermont	CWR
and		
Sherbrooke 2-3.3		
Sherbrooke 15-16	Essex County, Vermont	CWR

Location, Cultural Resources, Parks and Recreation and HMCS

Label	Cultural Resources	Parks and Recreation
Rodman Road	Former Gilead Railroad Station	
Hotel Road		
Turnouts 1, 2, 3, and 4		
Turnout 5		
Berlin 34.5-37	George Seaverns House The Elms/Eagle Hotel Samuel Penney House	
Berlin 41-43		
Number 6 Road		
Berlin 45-47	Robinson-Parsons Farm McLaughlin House and Garden Hershey Plow Company Building Deering Memorial United Methodist Church Paris Public Library Elisha F. Stone House Norway Historic District	Constitutional Field: The property encompasses four baseball fields. There are two fenced and wood buffered baseball fields on both the West and East sides of the SLR. Riverside Trail: The trail crosses directly underneath the SLR trestle. The trailhead is located to the East of the SLR.
Berlin 101-103	Mt. Jasper Lithic Source District	Jericho Mountain State Park: The State Park is managed by the New Hampshire Department of Resources and Economic Development and sits adjacent to the South of the SLR. The woods and natural habitat boarder the rail right of way.
Berlin 127.2-133.3		Fort Hill Wildlife Management Area: The Management Area is managed by the New Hampshire Fish and Game Department and sits adjacent to the Southwest of the SLR. The woods and natural habitat boarder the rail right of way.
Turnouts 6, 7, 8, 9, 10, and 11		
Sherbrooke 0.26-1.2 and Sherbrooke 2-3.3	Island Pond Historic District	Brighton Elementary School Park: The affiliated park sits adjacent to the South of the SLR. Railroad St. and woods buffer between the affiliated park and the Project
Sherbrooke 15-16		

Location, Hazardous Materials and Waste, Waterways, and Water Sources

Label	Hazardous Materials and Waste	Waterway	Water Source
Rodman Road	Savage Safe Handling General Electric		
Hotel Road		Little Androscoggin River	
Turnouts 1, 2, 3, and 4	Superior Carriers NGL Propane Terminal		
Turnout 5			
Berlin 34.5-37	Maine Wood Treaters	Little Androscoggin River	
Berlin 41-43	Oxford County Regional Airport Grover Precision		
Number 6 Road			
Berlin 45-47	Cornwall Wood Products Inc. Wastewater Treatment Facility	Little Androscoggin River	
Berlin 101-103		North Branch Upper Ammonoosuc River	
Berlin 127.2-133.3		Connecticut River	
Turnouts 6, 7, 8, 9, 10, and 11			
Sherbrooke 0.26-1.2 and	VTRANS-Island Pond Garage Northeast Kingdom Waste Management	Island Pond Pherrins River	Brighton Water System
Sherbrooke 2-3.3	Center-Brighton		
Sherbrooke 15-16	Northeast Kingdom Waste Management Center-Norton	Coaticook River	

Demographic-1 mile radius of the Line

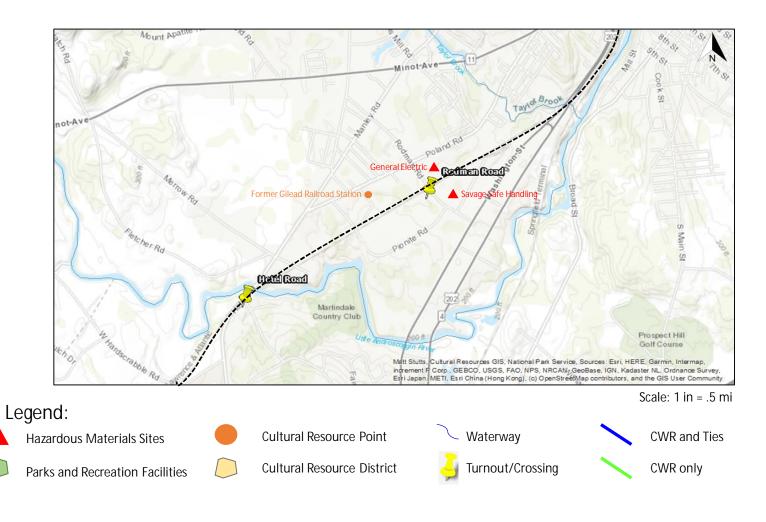
State:	Maine	New Hampshire	Vermont
County:	Androscoggin & Oxford Counties	Coos County	Essex & Orleans County
Total Population:	37,248	10,996	1,272
POC:	5,445	400	51
Hispanic:	713	120	10
Black:	1,669	71	0
American Indian:	108	11	0
Asian:	447	82	0
Pacific Islander:	0	2	0
Other:	57	7	0
Two or more:	2,451	143	41

Income and Poverty-County and State

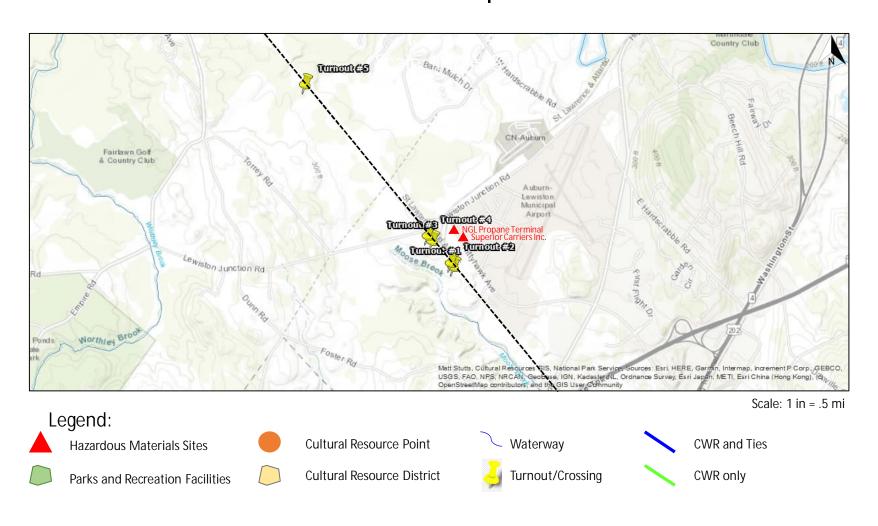
County:	Total Population (Entire County):	Average Household Income:	Percent Below Poverty Line:
Androscoggin County (ME):	107,391	\$58,824	10.4%
Oxford County (ME):	57,290	\$50,344	13.0%
Coos County (NH):	31,962	\$49,156	13.9%
Essex County (VT):	6,196	\$45,796	14.8%
Orleans County (VT):	27,170	\$48,826	12.7%

State:	Total Population	Average Household Income:	Percent Below Poverty Line:
	(State – 2016: ACS 5-year):		
Maine	1,329,923	\$58,824	10.9%
New Hampshire	1,327,503	\$78,571	7.5%
Vermont	624,340	\$63,293	10.1%

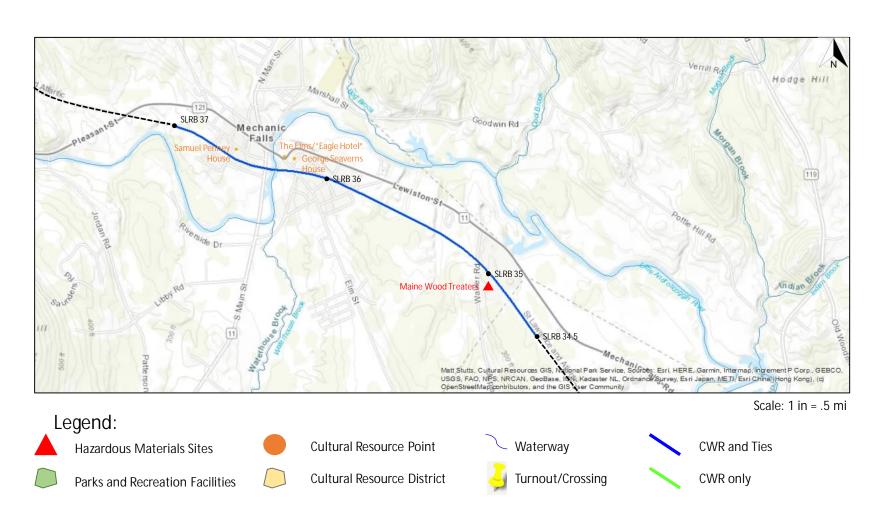
Rodman Road | Hotel Road



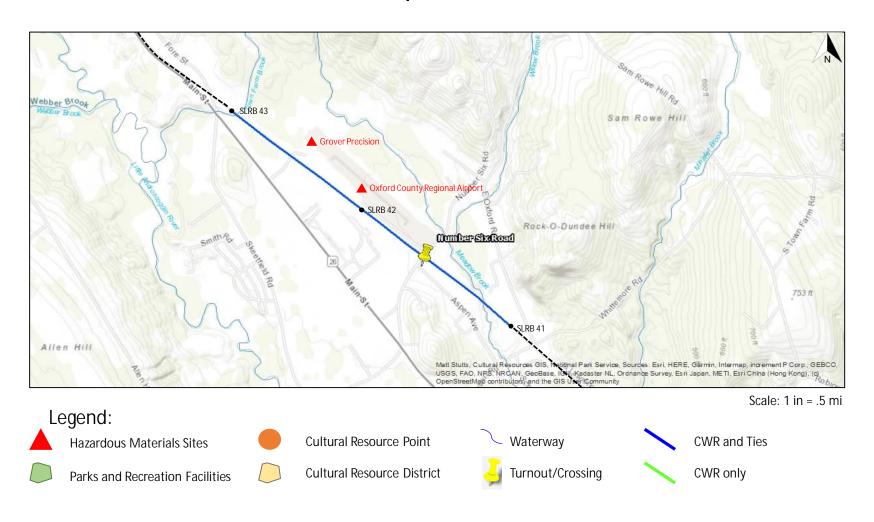
Turnout #1,2,3,4 | Turnout #5



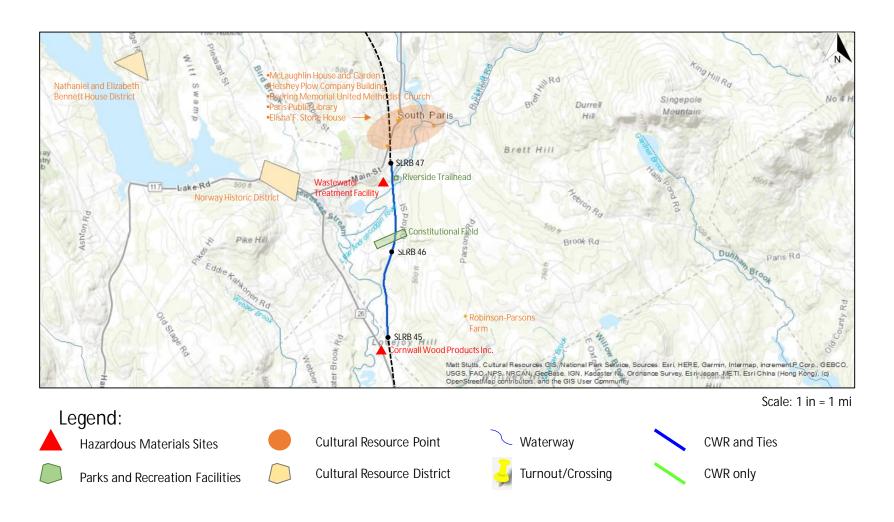
Berlin 34.5-37



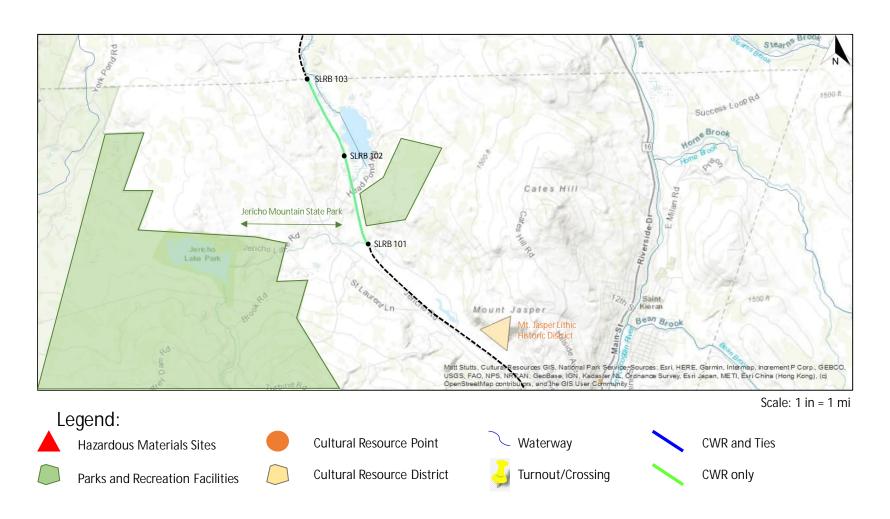
Berlin 41-43 | Number 6 Road



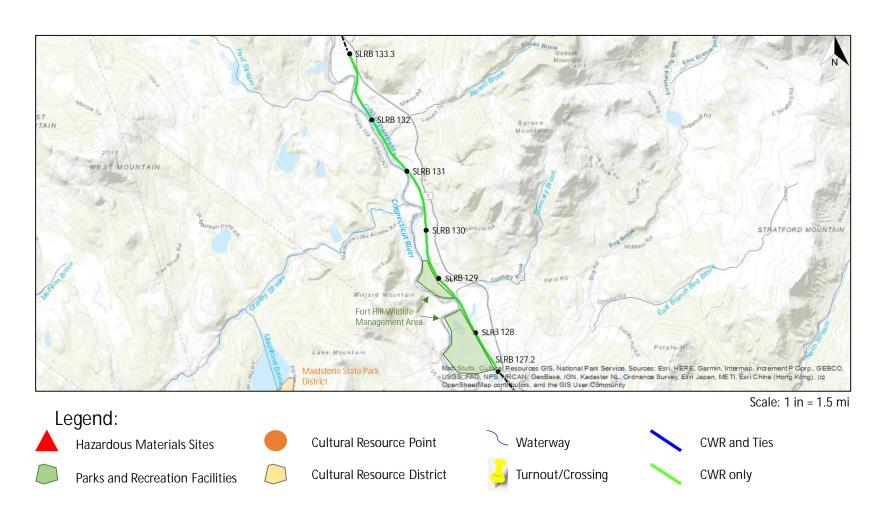
Berlin 45-47



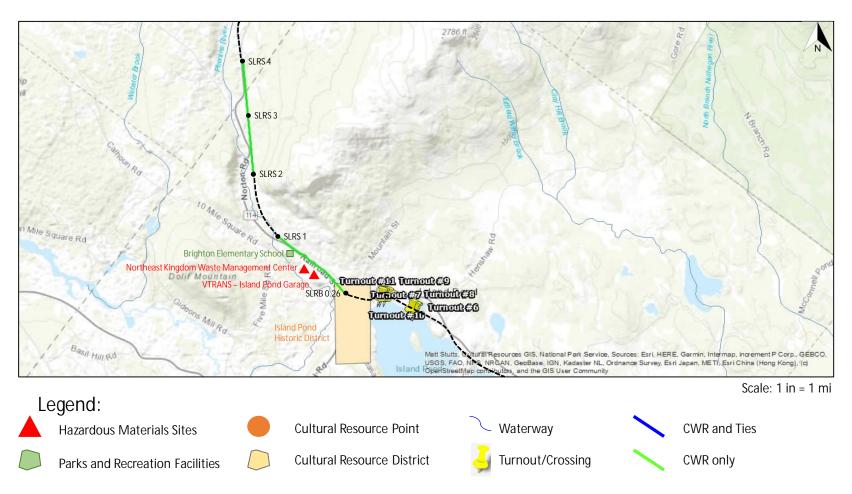
Berlin 101-103



Berlin 127.2-133.3



Turnout #6, 7, 8, 9, 10, 11 | Sherbrooke 0.26-1.2 | Sherbrooke 2-3.3



Sherbrooke 15-16

